

# **CYCLING**

Site: according to the stage

Cartagena

The following informations can change. Please check the modifications on our website and directly at the Games Center.

CATEGORIES: Reference date 31st December 2023

A: Under 35 years old

B: From 35 to 44 years old

C: From 45 to 54 years old

D: From 55 to 64 years old

F: 70 years old and over

## **COMPETITION SCHEDULE:**

MONDAY	TUESDAY	WEDNESDAY	THURSDAY	FRIDAY
MORNING	MORNING		MORNING	MORNING
Time Trial	First Stage		Second Stage	Third Stage

### **PRACTICAL INFORMATIONS:**

General classification by categories by cumulative time of the 4 stages.

Entrants will wear only one number for all the stages.

Accompanying people can compete, but they will not be ranked.

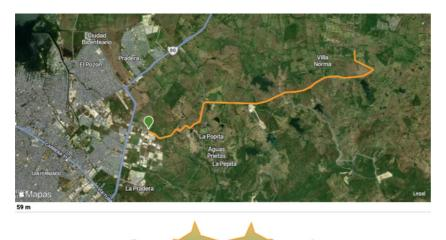
Medals will be awarded each evening to the winners of the day's stage.

#### **IMPORTANT:**

Helmet must be worn. People who are not wearing a helmet will not be allowed to start. Be careful: You have to respect the driving code rules otherwise you will be disqualified.

Medals award ceremony directly on site.

## **TIME TRIAL STAGE:**



Distance: 21,02 km

**Technical difficulty**: moderate

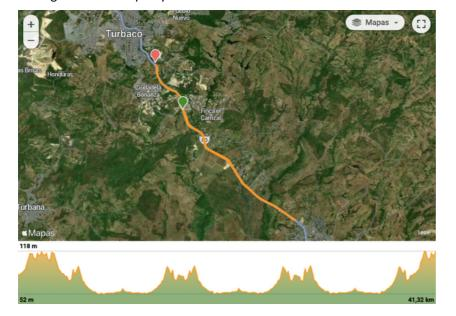
Positive elevation: 61m Negative elevation: 61m Maximum altitude: 59m Minimum altitude: 19m

Trailrank: 8

Type of route: circular

#### **FIRST STAGE:**

Stage that will start from El centro Recreacional Coco Frio, passing through the Municipality of Arjona and ending in the Municipality of Turbaco with a distance of 41.32 Km with a moderate difficulty.



Distance: 41,32 km

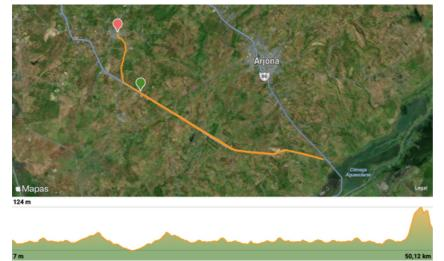
Technical difficulty: moderate Positive elevation: 287m Negative elevation: 257m Maximum altitude: 118m Minimum altitude: 52m

Trailrank: 12

**Type of route**: one way

# **SECOND STAGE:**

Stage that will start from El centro Recreacional Los Muleros, passing through the sector of La Cordialidad and finishing in the municipality of Turbana, with a distance of 50.12 km with moderate difficulty.



Distance: 50,12 km

Technical difficulty: moderate
Positive elevation: 209m
Negative elevation: 173m
Maximum altitude: 124m
Minimum altitude: 7m

Trailrank: 12

Type of route: one way

#### **THIRD STAGE:**

Round trip stage, which starts from the city of Cartagena in the Ramblas sector reaching Lomita Arena and returning again to the city of Cartagena in the residential complex of Barcelona. The distance of the route is 76.77 Km.



Distance: 76,77 km

Technical difficulty: moderate Positive elevation: 482m Negative elevation: 482m Maximum altitude: 82m Minimum altitude: 0m

Trailrank: 15

Type of route: circular